BOBACRES HANSON COUNTY LAND - MONDAY, OCTOBER 17TH AT 10:30AM -



"We Sell The Earth And Everything On It!" 800.251.3111 | Marion, SD | WiemanAuction.com Wieman Land & Auction Inc., 44628 SD HWY 44, Marion SD 57043



80 ACRES OF PLEASANT TOWNSHIP HANSON COUNTY LAND AT AUCTION

We will offer this farmland at public auction, located at the Wieman Auction Facility near Marion, SD on:

MONDAY, OCTOBER 17TH 10:30 AM

It is our privilege to offer this very desirable & highly productive farmland located just northwest of Emery, SD. The new buyer will receive possession for the 2023 crop year. This powerful tract would be a great addition for any farmer-operator, investor, or acreage seeker!

LAND LOCATION: From the west edge of Emery go 1 mile west to 428th Ave., then 2.5 miles north to 258th St., and ¹/₄ mile back to the east. South Side of the road

- This 80 acre tract has approx. 78.14 acres tillable with the balance in roadway.
- This tract has great eye appeal with the tillable acres lying level to gently rolling.
- Soil Types are Hand loam & Clarno-Ethan-Bonilla loams loam
- This tract carries a weighted Productivity index average of 71.4
- According to the Hanson County treasurer, the 2021 taxes due in 2022 were \$1,374.86
- Property is located in the Bridgewater-Emery School District 30-3.

LEGAL: The E ½ of the NW ¼ in Section 14-102N-57W, Hanson County, SD.

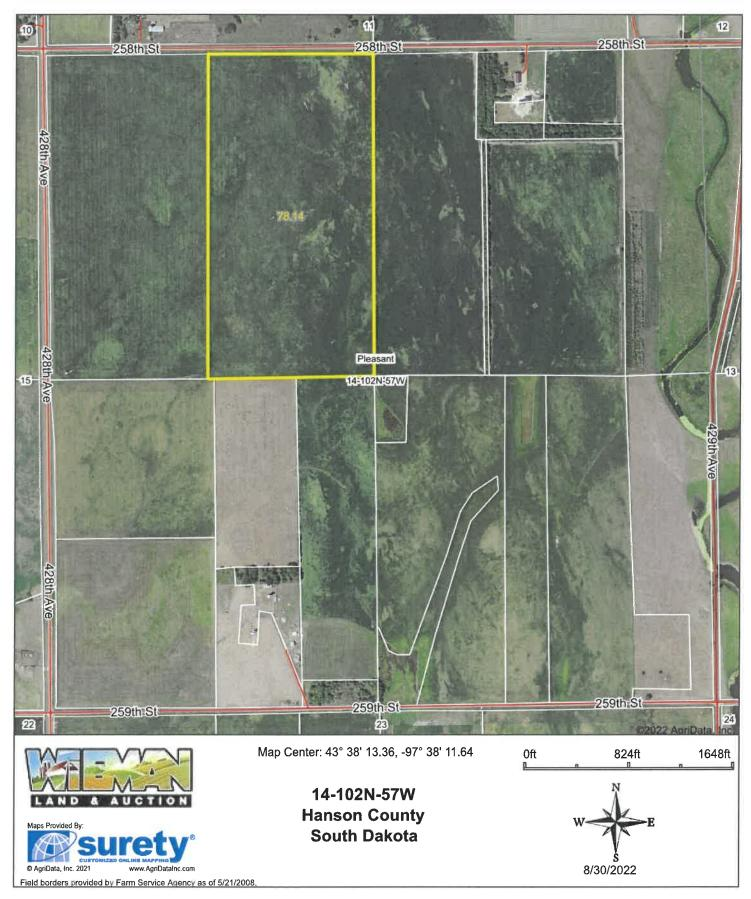
TERMS: Cash Sale with 15% nonrefundable down payment on Sale Day and the balance on or before December 16, 2022. A warranty deed will be provided. Title insurance will be utilized with the cost of Owner's Policy split 50/50 between buyer and seller. New Buyer will receive full possession for the 2023 Crop Year. Seller will credit the buyer for all the 2022 RE Taxes due in 2023 at closing. Sold subject to the owner's confirmation and any easement of record – Come prepared to buy! Wieman Land & Auction Co., Inc. is representing the seller in this transaction.

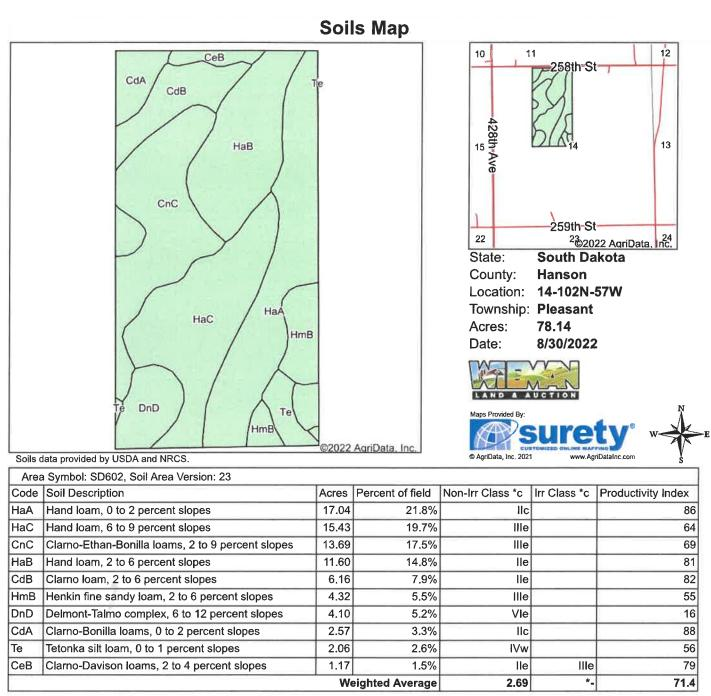
Note: If a land purchase is in your plans – please check out this great tract. We invite you to view this parcel of land at your convenience. For an information packet, go to <u>www.wiemanauction.com</u> or call our office at 800-251-3111. Auction will be held at the Wieman Auction Facility near Marion, SD. Come prepared to buy!

NORMA LETCHER ESTATE – OWNER

Wieman Land & Auction Co., Inc. 800-251-3111 Marion SD Rich, Kevin, Mike, Derek, Ryan Wieman & Nathan Timmermans – Land Brokers www.wiemanauction.com Mike Fink Closing Attorney Bridgewater, SD 605-729-2552

Aerial Map



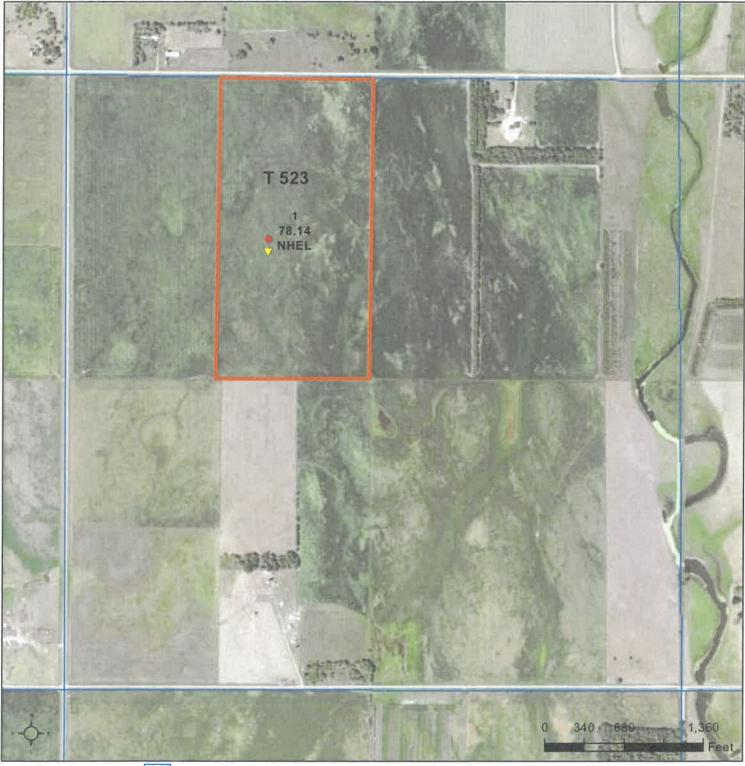


*c: Using Capabilities Class Dominant Condition Aggregation Method

*- Irr Class weighted average cannot be calculated on the current soils data due to missing data.



United States Department of Agriculture Hanson County, South Dakota



Common Land Unit PLSS

- Cropland Tract Boundary
- Wetland Determination Identifiers
 - Restricted Use
 - V Limited Restrictions
 - Exempt from Conservation
 - Compliance Provisions

Unless otherwise noted, crops listed below are: Non-irrigated Intended for Grain Producer initial Corn = Yellow Date Soybeans = Common Wheat - HRS or HRW Sunflowers = Oil or Non-oil 2022 Program Year Map Created August 26, 2022

Farm **3823**

14-102N-57W-Hanson

United States Department of Agriculture (USDA) Farm Service Agency (FSA) maps are for FSA Program administration only. This map does not represent a legal survey or reflect actual ownership; rather it depicts the information provided directly from the producer and/or National Agricultural Imagery Program (NAIP) imagery. The producer accepts the data 'as is' and assumes all risks associated with its use. USDA-FSA assumes no responsibility for actual or consequential damage incurred as a result of any user's reliance on this data outside FSA Programs. Wetland identifiers do not represent the size, shape, or specific determination of the area. Refer to your original determination (CPA-026 and attached maps) for exact boundaries and determinations or contact USDA Natural Resources Conservation Service (NRCS).

SOUTH DAKOTA HANSON

Form: FSA-156EZ

See Page 2 for non-discriminatory Statements.



United States Department of Agriculture Farm Service Agency

Abbreviated 156 Farm Record

Operator Name	:		
Farms Associated with Operator	:		
CRP Contract Number(s)	:	None	
Recon ID	:	46-061-2016-17	
Transferred From	:	None	
ARCPLC G/I/F Eligibility	:	Eligible	
			Farm Lar
C	T		

				Farm Land	Data				
Farmland	Cropland	DCP Cropland	WBP	WRP	CRP	GRP	Sugarcane	Farm Status	Number Of Tracts
78.14	78.14	78.14	0.00	0.00	0.00	0.00	0.00	Active	1
State Conservation	Other Conservation	Effective DCP Cropland	Double (Cropped	MPL	Acre Election	EWP	DCP Ag.Rel. Activity	Broken From Native Sod
0.00	0.00	78.14	0.0	00	0.00		0.00	0.00	0.00

	Crop Election Choice	
ARC Individual	ARC County	Price Loss Coverage
CORN, SOYBN	None	None

		DCP Crop Data		
Crop Name	Base Acres	CCC-505 CRP Reduction Acres	PLC Yield	HIP
Corn	25.49	0.00	128	
Soybeans	42.11	0.00	37	
TOTAL	67.60	0.00		


NOTES

Tract Number	:	523
Description	:	E NW 14 102 57
FSA Physical Location	:	SOUTH DAKOTA/HANSON
ANSI Physical Location	:	SOUTH DAKOTA/HANSON
BIA Unit Range Number	:	
HEL Status	:	NHEL: No agricultural commodity planted on undetermined fields
Wetland Status	:	Tract contains a wetland or farmed wetland
WL Violations	:	None
Owners	:	KEITH LETCHER, BRAD LETCHER, KYLE LETCHER
Other Producers	:	None
Recon ID	:	None

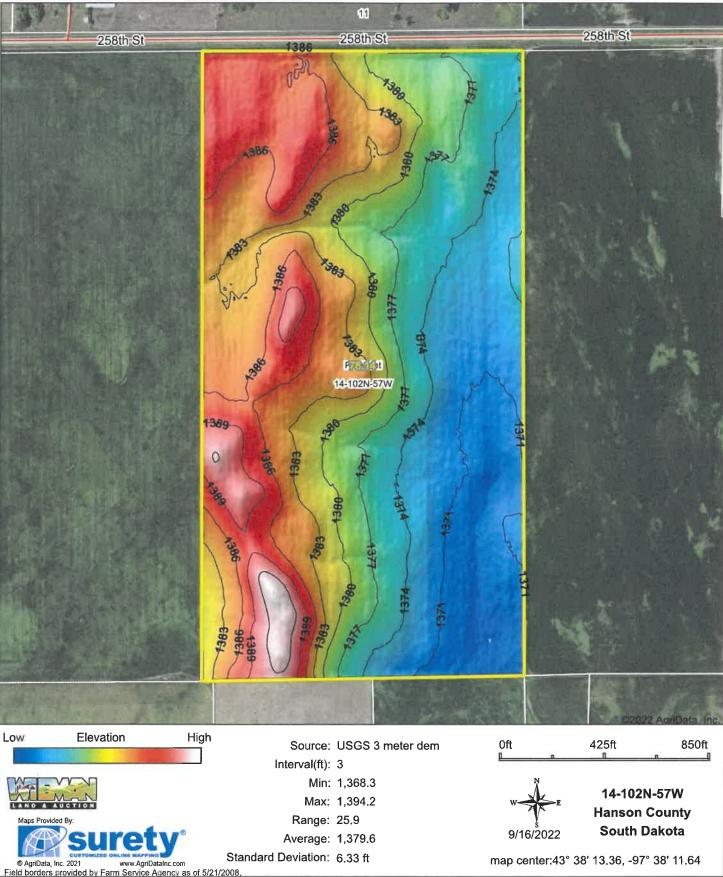
Tract Land Data

Farm Land	Cropland	DCP Cropland	WBP	WRP	CRP	GRP	Sugarcane
78.14	78.14	78.14	0.00	0.00	0.00	0.00	0.00
State Conservation	Other Conservation	Effective DCP Cropland	Double Cropped	MPL	EWP	DCP Ag. Rel Activity	Broken From Native Sod
0.00	0.00	78.14	0.00	0.00	0:00	0.00	0.00

	DCP Crop Data	2	
Crop Name	Base Acres	CCC-505 CRP Reduction Acres	PLC Yield



Topography Hillshade



• This 80 acre tract has approx. 78.14 acres tillable with the balance in roadway

• This tract has great eye appeal with the tillable acres lying level to gently rolling

Soil Types are Hand Ioam & Clarno-Ethan-Bonilla
loams loam

• This tract carries a weighted Productivity index average of 71.4

• According to the Hanson County treasurer, the 2021 taxes due in 2022 were \$1,374.86

• Property is located in the Bridgewater-Emery School District 30-3



NOTES

BO ACRES HANSON COUNTY LAND

MONDAY, OCTOBER 17TH AT 10:30AM

Auction will be held at the Wieman Auction Facility near Marion, SD

TERMS: Cash Sale with 15% nonrefundable down payment on Sale Day and the balance on or before December 16, 2022. A warranty deed will be provided. Title insurance will be utilized with the cost of Owner's Policy split 50/50 between buyer and seller. New Buyer will receive full possession for the 2023 Crop Year. Seller will credit the buyer for all the 2022 RE Taxes due in 2023 at closing. Sold subject to the owner's confirmation and any easement of record - Come prepared to buy! Wieman Land & Auction Co., Inc. is representing the seller in this transaction.

"We Sell The Earth And Everything On It!" 800.251.3111 | Marion, SD | WiemanAuction.com Wieman Land & Auction Inc., 44628 SD HWY 44, Marion SD 57043



Saint Martin 🚺